### Rock River Coalition Dodge County Stream Monitoring

Addie Schlussel Stream Monitoring and AIS Program Coordinator Rock River Coalition

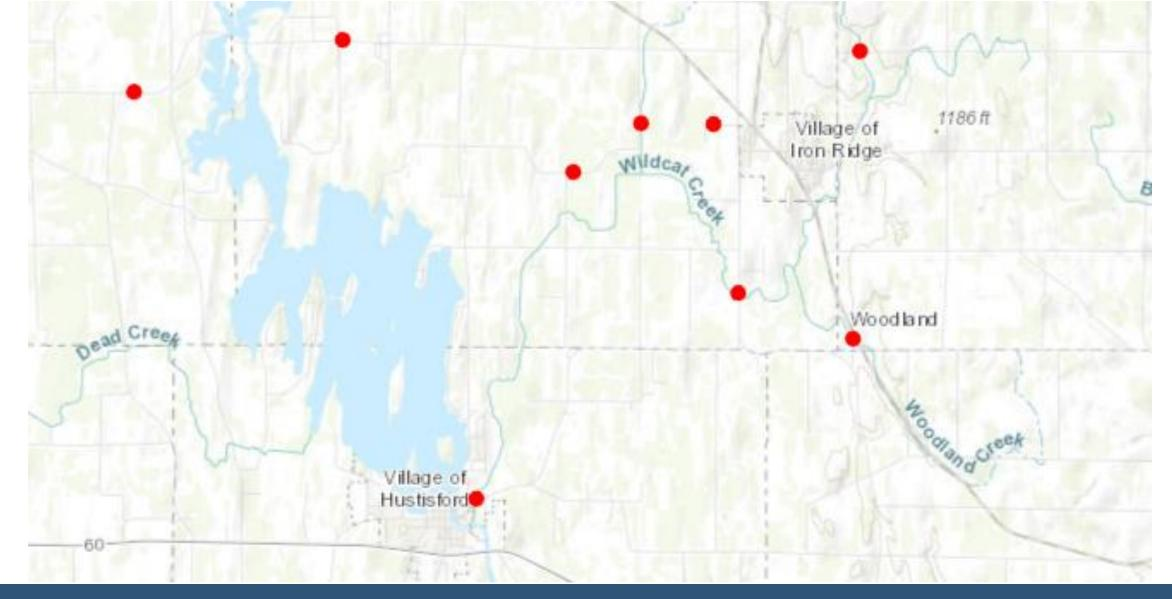




## **Stream Monitoring Program: Stations**

- 2 volunteer training workshops, 5 volunteer teams
- 2 stations in Lake Sinissippi watershed
  - Unnamed tributaries to Lake Sinissippi at Strange Rd and CTH S
- 7 stations in Wildcat Creek watershed
  - Wildcat Creek at Hwy 67 and CTH R
  - Woodland Creek at CTHWS
  - Neda Creek at Downer Rd
  - Lentz Creek at West Iowa Rd
- Plans to expand to Fox Lake, Beaver Dam Lake, and Watertown in 2022



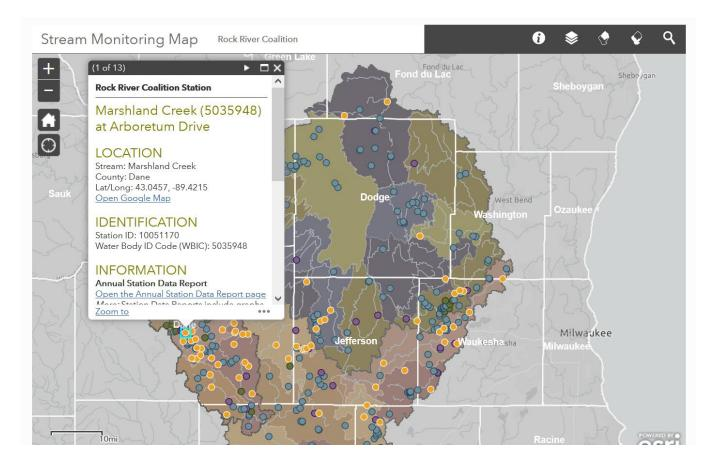




# Stream Monitoring Program: Data

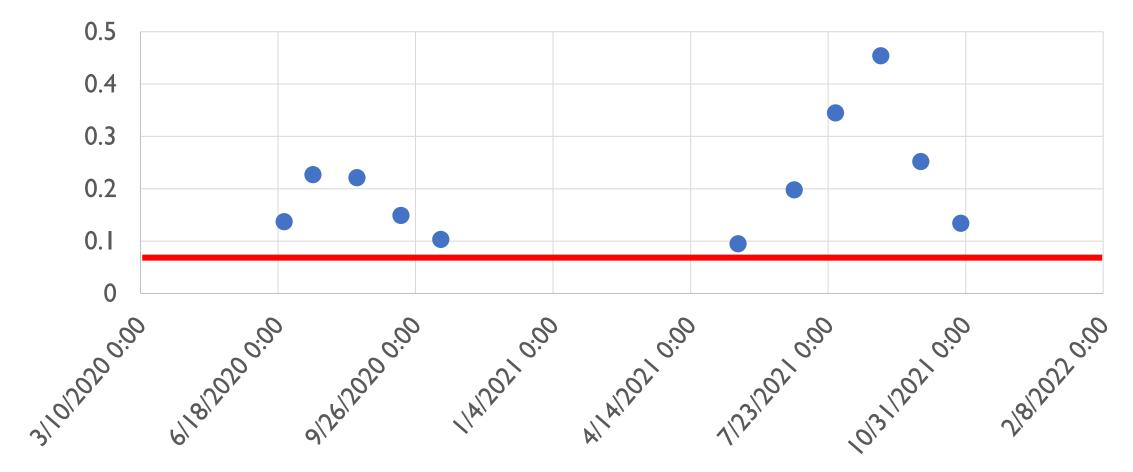
- Monthly monitoring May Oct
  - Total phosphorus
  - Temperature
  - Transparency
  - Dissolved oxygen
  - Stream flow
  - Biotic index
- All data available through WDNR

and on RRC website





#### Unnamed trib (5031431) to Sinissippi Lake at CTH S - west Total Phosphorus (mg/L)





#### Unnamed Trib (5031378) at CTH S - east Total Phosphorus (mg/L)

